

Demographic and Income Profile

Manatee County, FL 4
Manatee County, FL (12081)

Geography: County

Prepared by Esri

Summary	Cer	sus 2010		2017		20
Population		322,833		376,566		421,8
Households		135,729		157,353		175,8
Families		88,149		101,480		113,0
Average Household Size		2.34		2.36		2
Owner Occupied Housing Units		96,818		105,569		117,5
Renter Occupied Housing Units		38,911		51,784		58,3
Median Age		45.6		47.8		4
Trends: 2017 - 2022 Annual Rate		Area		State		Natio
Population		2.30%		1.36%		0.8
Households		2.25%		1.30%		0.7
Families		2.18%		1.25%		0.7
Owner HHs		2.17%		1.19%		0.7
Median Household Income		2.18%		2.13%		2.1
				17		22
Households by Income			Number	Percent	Number	Perc
<\$15,000			16,671	10.6%	17,687	10.
\$15,000 - \$24,999			18,106	11.5%	18,077	10.
\$25,000 - \$34,999			17,251	11.0%	16,608	9.
\$35,000 - \$49,999			22,885	14.5%	22,066	12.
\$50,000 - \$74,999			30,025	19.1%	32,550	18.
\$75,000 - \$99,999			19,162	12.2%	25,375	14.
\$100,000 - \$149,999			19,085	12.1%	25,027	14.
\$150,000 - \$199,999			6,943	4.4%	9,066	5.
\$200,000+			7,225	4.6%	9,421	5.
Median Household Income			\$52,136		\$58,071	
Average Household Income			\$74,163		\$84,554	
Per Capita Income			\$31,422		\$35,637	
	Census 20	10	2017		2022	
Population by Age	Number	Percent	Number	Percent	Number	Perc
0 - 4	18,322	5.7%	19,582	5.2%	21,583	5.
5 - 9	18,136	5.6%	19,915	5.3%	21,391	5.
10 - 14	18,527	5.7%	20,541	5.5%	22,764	5.
15 - 19	18,100	5.6%	19,147	5.1%	21,384	5.
20 - 24	16,031	5.0%	18,908	5.0%	19,169	4.
25 - 34	32,753	10.1%	40,009	10.6%	44,699	10.
35 - 44	36,727	11.4%	38,460	10.2%	44,201	10.
45 - 54	44,048	13.6%	45,287	12.0%	45,459	10.
55 - 64	45,080	14.0%	54,014	14.3%	58,316	13.
65 - 74	38,985	12.1%	54,325	14.4%	64,691	15.
75 - 84	26,196	8.1%	32,094	8.5%	41,823	9.
85+	9,928	3.1%	14,284	3.8%	16,376	3.
	Census 20	10	20	17	20	22
Race and Ethnicity	Number	Percent	Number	Percent	Number	Perc
White Alone	264,322	81.9%	301,874	80.2%	331,324	78.
Black Alone	28,230	8.7%	33,618	8.9%	38,163	9.
American Indian Alone	1,044	0.3%	1,302	0.3%	1,533	0.
Asian Alone	5,275	1.6%	7,769	2.1%	10,383	2.
Pacific Islander Alone	218	0.1%	296	0.1%	365	0.
Some Other Race Alone	17,260	5.3%	22,654	6.0%	28,583	6.
Two or More Races	6,484	2.0%	9,053	2.4%	11,505	2.
TWO OF FIOTE Races						
Hispanic Origin (Any Race)	47,955	14.9%	63,032	16.7%	78,394	18.

December 11, 2017

©2017 Esri Page 1 of 2

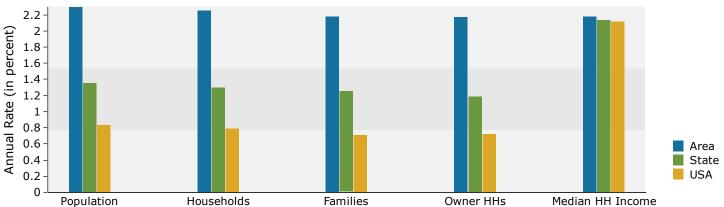


Demographic and Income Profile

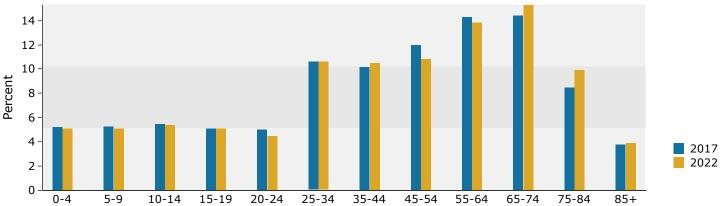
Manatee County, FL 4
Manatee County, FL (12081)
Geography: County

Prepared by Esri

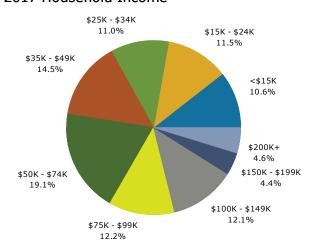




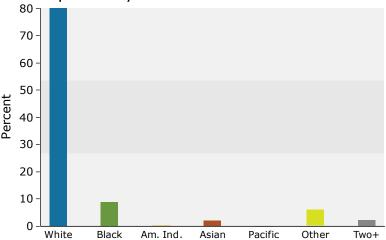
Population by Age



2017 Household Income



2017 Population by Race



2017 Percent Hispanic Origin: 16.7%

Source: U.S. Census Bureau, Census 2010 Summary File 1. Esri forecasts for 2017 and 2022.

©2017 Esri Page 2 of 2